

77°52'0"W

77°51'30"W

77°51'0"W

77°50'30"W

41°24'0"N

41°24'0"N

41°23'30"N

41°23'30"N

41°23'0"N

41°23'0"N

41°22'30"N

41°22'30"N

77°52'0"W

77°51'30"W

77°51'0"W

77°50'30"W

FIRE TOWER RD















SHINTOWN RD

TAMARACK RD

144

14

MAP KEY

-  COUNTYWIDE INDEX GRID
-  HOSPITAL
-  FIRE STATIONS
-  MILEMARKERS
-  LANDING ZONES
-  LIMITED ACCESS 4 LN
-  LIMITED ACCESS INTERSTATE
-  STATE HIGHWAY 2 LN
-  STREETS
-  LANES, DRIVEWAYS, UTILITY ROADS
-  STREAMS
-  BOROUGH
-  CITY
-  TOWNSHIP



1 inch equals 1,500 feet



29	30	31
42	43	44
56	57	58

PAGE
43